

Republic of the Philippines **DEPARTMENT OF SCIENCE AND TECHNOLOGY Philippine Atmospheric, Geophysical and Astronomical Services Administration (PAGASA)** Weather Division

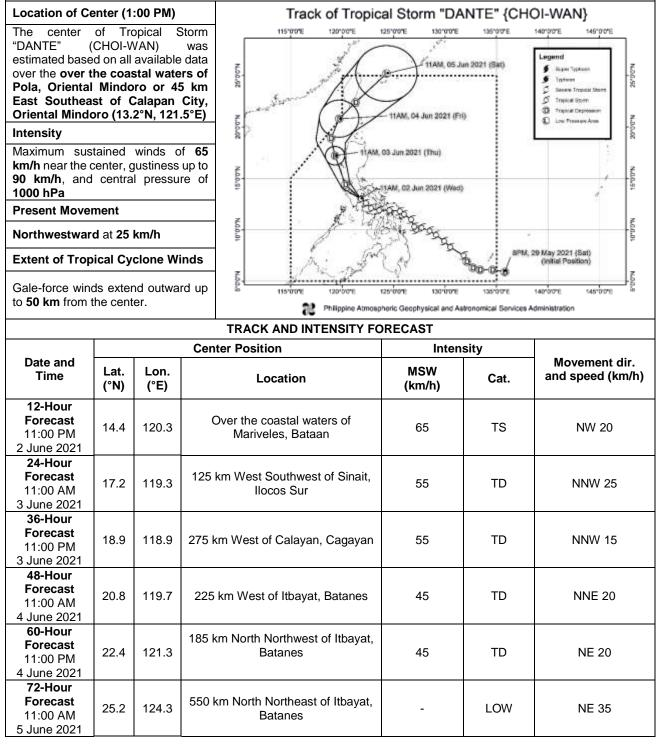


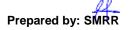
TROPICAL CYCLONE BULLETIN NO. 20

Tropical Storm "DANTE" (CHOI-WAN) Issued at 2:00 PM, 2 June 2021

Valid for broadcast until the next bulletin at 5:00 PM today

TROPICAL STORM "DANTE" CONTINUES TO MOVE NORTHWESTWARD TOWARDS THE SOUTHWESTERN PORTION OF BATANGAS-NORTHEASTERN PORTION OF ORIENTAL MINDORO.





Checked by: JSG



Republic of the Philippines DEPARTMENT OF SCIENCE AND TECHNOLOGY Philippine Atmospheric, Geophysical and Astronomical Services Administration (PAGASA) Weather Division

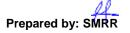


TROPICAL CYCLONE BULLETIN NO. 20 Tropical Storm "DANTE" (CHOI-WAN)

Issued at 2:00 PM, 2 June 2021

Valid for broadcast until the next bulletin at 5:00 PM today

	TROPICAL CYCLONE WIND SIG	NALS IN EFFECT	
TCWS No.	Luzon	Visayas	Mindanao
2 (Damaging gale-force winds prevailing or expected within 24 hours)	The northern portion of Romblon (Corcuera, Banton, Concepcion), Marinduque, the northern and central portion of Oriental Mindoro (Roxas, Bongabong, San Teodoro, Puerto Galera, Baco, City of Calapan, Naujan, Victoria, Socorro, Pola, Pinamalayan, Gloria, Bansud), the northern and central portion of Occidental Mindoro (Sablayan, Santa Cruz, Paluan, Mamburao, Abra de llog, Lubang Islands), Batangas, Cavite, Bataan, the southwestern portion of Bulacan (Calumpit, Bulacan, City of Malolos, Paombong, Hagonoy), the western portion of Pampanga (Masantol, Macabebe, Sasmuan, Lubao, Floridablanca, Porac, Guagua, Santa Rita, Angeles City, Mabalacat City, Minalin, Bacolor), Zambales, the western portion of Tarlac (Bamban, Capas, San Jose, Mayantoc, Camiling, Santa Ignacia, San Clemente),and the western portion of Pangasinan (Bolinao, Anda, Bani, Agno, Burgos, Infanta, Dasol, City of Alaminos, Mabini, Sual, Labrador, Bugallon, Aguilar, Mangatarem, Bayambang, Urbiztondo, Basista, Malasiqui, San Carlos City, Santa Barbara, Mangaldan, Dagupan City, Calasiao, Binmaley, Lingayen)		-
1 (Strong winds prevailing or expected within 36 hours)	The rest of Romblon, the rest of Oriental Mindoro, the rest of Occidental Mindoro, the western portion of Quezon (Sampaloc, Mauban, Lucban, City of Tayabas, Candelaria, San Antonio, Tiaong, Dolores, Sariaya, Pagbilao, Lucena City, Atimonan, Padre Burgos, Agdangan, Pitogo, Unisan, Gumaca, Lopez, Plaridel, Macalelon, Catanauan, General Luna, Buenavista, Mulanay, San Narciso, San Andres, San Francisco), Laguna, Metro Manila, Rizal, the rest of Bulacan, the rest of Pampanga, the rest of Tarlac, the western portion of Nueva Ecija (Cabiao, San Antonio, City of Gapan, San Isidro, San Leonardo, Jaen, Zaragoza, Licab, Guimba, Cuyapo, Nampicuan, Talugtug, Quezon, Aliaga, Santa Rosa), the rest of Pangasinan, the southern portion of Benguet (Itogon, Tuba, Sablan, Baguio City, La Trinidad, Kapangan, Tublay), and La Union	Aklan, and the northern portion of Antique (Tibiao, Culasi, Sebaste, Pandan, Libertad, Caluya)	-
	Tropical Cyclone Wind Signal in othe	r areas is hereby lifted.	<u> </u>



WFFC, BIR Road, Diliman, Quezon City





Republic of the Philippines **DEPARTMENT OF SCIENCE AND TECHNOLOGY Philippine Atmospheric, Geophysical and Astronomical Services Administration (PAGASA)** Weather Division



TROPICAL CYCLONE BULLETIN NO. 20

Tropical Storm "DANTE" (CHOI-WAN)

Issued at 2:00 PM, 2 June 2021

Valid for broadcast until the next bulletin at 5:00 PM today

HAZARDS AFFECTING LAND AREAS

Heavy Rainfall

Today through tomorrow morning, Tropical Storm "DANTE" is forecast to bring:

- Moderate to heavy with at times intense rains over CALABARZON, Romblon, Marinduque, Occidental Mindoro, Oriental Mindoro, Aklan, Antique, Capiz, Bataan, Zambales, and Pangasinan.
- Moderate to heavy rains over the rest of Central Luzon, Metro Manila, the northern portion of Palawan including Calamian, Cuyo, and Cagayancillo Islands, Iloilo, and Guimaras
- Light to moderate with at times heavy rains over Bicol Region, Benguet, Nueva Vizcaya, Quirino, Negros Occidental, and the rest of MIMAROPA.
- Under these conditions and considering antecedent rainfall, scattered to widespread flooding (including flash floods) and rain-induced landslides are expected, especially in areas with high or very high susceptibility to these hazards as identified in hazard maps. Adjacent or nearby areas may also experience flooding in the absence of such rainfall occurrence due to surface runoff or swelling of river channels.

Severe Winds

- Strong winds to gale-force winds are possible over the areas where Tropical Cyclone Wind Signal #2 is hoisted. Such conditions may bring generally light to moderate damage to structures and vegetation.
- Strong winds (strong breeze to near gale) which may cause generally very light damage to structures and vegetation may be experienced in areas where TCWS #1 is in effect.

HAZARDS AFFECTING COASTAL WATERS

- In the next 24 hours, rough to very rough seas (2.5 to 4.0 m) will be experienced over the seaboards of areas where TCWS #2 is in effect and the seaboards of Bicol Region. Sea travel is risky for small seacrafts over these waters. Mariners without the proper experience should immediately seek safe harbor.
- Moderate to rough seas (1.2 to 3.0 m) over the seaboard of areas where TCWS #1 is in effect, the remaining seaboards of Visayas, the seaboard of Caraga, the northern seaboard of Northern Mindanao, and the eastern seaboard of Davao Oriental. Mariners of small seacrafts are advised to take precautionary measures when venturing out to sea. Inexperienced mariners should avoid navigating in these conditions.

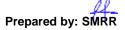
TRACK AND INTENSITY OUTLOOK

- "DANTE" will continue moving generally northwestward and may pass near or in the vicinity of Oriental Mindoro or the southwestern portion of Batangas before turning north northwestward making another landfall over Bataan tonight. It will then traverse or pass near Zambales and Pangasinan tomorrow morning.
- This tropical storm is forecast to maintain its strength until it makes landfall over mainland Luzon. Further land interaction with the rugged terrain of mainland Luzon will weaken "DANTE" into a tropical depression tonight or tomorrow morning.

Considering these developments, the public and disaster risk reduction and management offices concerned are advised to take all necessary measures to protect life and property. Persons living in areas identified to be highly or very highly susceptible to these hazards are advised to follow evacuation and other instructions from local officials. For heavy rainfall warnings, thunderstorm/rainfall advisories, and other severe weather information specific to your area, please monitor products issued by your local PAGASA Regional Services Division.

Unless an intermediate bulletin is released, the next tropical cyclone bulletin will be issued at 5:00 PM today.

DOST-PAGASA



WFFC, BIR Road, Diliman, Quezon City

